Landscape correlates of sand racer species (Lacertidae; *Psammodromus*) segregation in their contact area along the Conquense Drove Road (Cuenca, Iberian Peninsula)

Juan E. Malo^{1,2}, Antonio Martín-Higuera³, Cristina Mata^{1,2}, Francisco M. Azcárate^{1,2}

- ¹ Terrestrial Ecology Group (TEG-UAM), Departamento de Ecología, Facultad de Ciencias, Universidad Autónoma de Madrid, C Darwin 2, 28049 Madrid, Spain
- ² Centro de Investigación en Biodiversidad y Cambio Global (CIBC-UAM), Universidad Autónoma de Madrid, C Darwin 2, 28049 Madrid, Spain
- ³ Área de Herpetología, Asociación Iberozoa, 28760 Tres Cantos, Spain

Received: 26 January 2023; returned for review: 23 March 2023; accepted 28 April 2023.

The Edwards's sand racer (*Psammodromus edwarsianus*) was recognised as distinct from the Spanish sand racer (*P. hispanicus*) a decade ago, but both their distributions and interspecific range limits are poorly defined. Results of sampling both species along 70km of the Conquense Drove Road (Central Spain) indicate a clear North/South segregation, with *P. edwarsianus* inhabiting the area North of Las Pedroñeras and *P. hispanicus* the South. The segregation corresponds with lithological and vegetation differences, hard calcareous substrates in the North and softer sandy sedimentary material in the South. The latter is associated with more intensive agricultural land-use in contrast to the persistence of copses and scrub on the calcareous terrain. The results provide new data on the regional distribution of both species. They also highlight the potential value of this species-pair as a model for study of interactions and habitat segregation in lacertids.

Key words: Allopatry; cañada; differentiation; distribution; niche; *Psammodromus edwarsianus*; *Psammodromus hispanicus*.

Comprehensive knowledge of taxonomy and species distribution is key to their conservation, given that it enables a focus on particular species and sites as well as on the most effective interventions (Groves *et al.* 2002, Mace 2004). Regarding reptiles, knowledge about distributions, even within Europe, is still fragmentary for many elusive species and further complicated by recent taxonomic revisions based on molecular analyses that have resulted in significant changes to the species list (Speybroeck *et al.* 2020). Identifying

species distributions and the factors related to them is thus a priority in the continent, which is subject to intense anthropic pressures and climate change (Falaschi *et al.* 2019).

The Iberian Peninsula is an important region at the European scale for lacertid diversity, with 8 genera and 27 native species (García-Porta *et al.* 2019, Speybroeck *et al.* 2020). This diversity arises both from the confluence of taxa of Mediterranean and Atlantic affinities and the strong processes of evolutionary divergence of lacertids and

DOI: http://dx.doi.org/10.11160/bah.251

^{*}Correspondence: E-mail: je.malo@uam.es

other reptile groups recorded in the southeast and on both sides of the Strait of Gibraltar (Kaliontzopoulou et al. 2011, Mar-TÍNEZ-FREIRÍA et al. 2020). Recent taxonomic revisions of lacertids have resulted in the recognition of new Iberian species of the genera Podarcis, Psammodromus and Timon (Speybroeck et al. 2020). Nevertheless, information on the distribution of these species is very incomplete, even at a 10km-square scale (SIARE 2022), and their actual distribution ranges are conditioned by recent taxonomic changes, such as speciessplitting. Investigating species distributions across contact zones between phylogenetically sister or cryptic species of the above genera is thus of outstanding relevance.

Sand racers of the Psammodromus hispanicus group constitute a paradigm in this respect. Three species have recently been recognised as independent entities according to morphological, genetic and ecological data (Fitze et al. 2011, San-José et al. 2012): P. occidentalis inhabits western Spain and Portugal, P. hispanicus occupies a central belt in Spain and the known distribution of P. edwarsianus extends from southeast Spain along the Mediterranean coastlands as far as southwestern France, as well as large areas of inland Spain (Bisbal-Chinesta & Garcia-Marsà 2015, Faria et al. 2021). Two species are thus endemic to the Iberian Peninsula but the range limits of all three are still poorly defined and suggest large areas of potential overlap. Phenotypic differences between P. occidentalis and P. hispanicus are small and they are thus difficult to separate in the field (Fitze et al. 2011). Therefore, uncertainty regarding their distribution limits, and

the factors that underlie these, may persist for some time yet. In contrast, *P. edwarsianus* can be readily identified by the presence of a supralabial scale below the subocular scale (Fitze *et al.* 2011, San-José *et al.* 2012), enabling its distribution relative to that of *P. hispanicus* to be clearly established within the vast expanse of potential range contact suggested by the most up to date information on their ranges (Faria *et al.* 2021, SIARE 2022).

Consequently, these latter two Iberian sand racer species may conform an interesting model to study spatial patterns of overlap and segregation in phylogenetically close species (Gomes et al. 2016, Cordero et al. 2021). Divergence of these species is dated around 4.78 (1.5-8.7) Mya, coinciding with the profound geographical and climatological changes that followed the opening of the Strait of Gibraltar after the Messinian salinity crisis (FITZE et al. 2011). Distribution models of both species at the Iberian Peninsula scale point to P. edwarsianus inhabiting drier, warmer areas with less shrub cover (Fitze et al. 2011), although such predictions may well differ at smaller spatial scales (Brambilla et al. 2019, Goudarzi et al. 2021). Both species have extensive ranges and are associated with grasslands having some degree of shrub cover, that therefore may be analysed along extensive, relatively continuous gradients that may respond quite rapidly to environmental changes.

Drove roads (termed 'Cañadas' in Spanish), the traditional tracks used to move livestock between villages and grazing areas, have attracted scientific attention since they function as ecological corridors or wildlife reservoirs across highly dis-

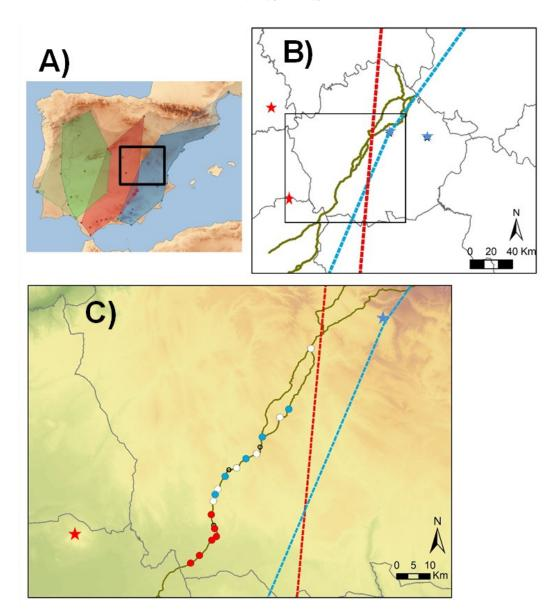


Figure 1: Spatial arrangement of sampling in relation to the known distribution of *Psammodro-mus hispanicus* (red) and *P. edwarsianus* (blue) according to Faria *et al.* 2021 (Map A). The black rectangle in map in A) is enlarged in B) to show in greater detail the two known localities of each species (red and blue stars, respectively) together with their distribution limits in the region (*P. hipanicus* to the west of red broken line, *P. edwarsianus* east of blue broken line), as well as the Conquense Drove Road in green. Thin black lines correspond to province limits. C) Locations of sampling points along the drove road with confirmed presence of *P. hispanicus* (red dots) and *P. edwarsi-anus* (blue dots) during this study. White dots correspond to locations with confirmed presence of sand racers where no capture was achieved, and empty circles show where no sand racers were observed. Red and blue lines and stars same as in B).

turbed landscapes (Azcárate et al. 2013a, HILTY et al. 2020, MALO & MATA 2021). They are continuous strips of land, 20–75m wide, cutting across the whole territory, which were preserved for livestock movements and have remained unploughed since remote times. They have thus preserved ancient grasslands and their integral ecological processes (e.g., Manzano & Malo 2006) and may serve as refuges for invertebrates or small vertebrates alike (Azcárate et al. 2013b, Hevia et al. 2013, 2016). In areas such as La Mancha (Central Spain), where most of the countryside is cropped, they are one of the few areas protected from ploughing and that may interconnect surviving small patches of natural grasslands, forests and scrub. The 'Cañada Real Conquense' is outstanding in this respect since it connects the protected woodlands of the Sierra Morena with the Serranía de Cuenca, cutting across over 200km of the plains of La Mancha in the Provinces of Ciudad Real and Cuenca (Oteros-Rozas et al. 2013); one of the areas of the Iberian Peninsula known to have least connectivity for wildlife (Rodríguez et al. 2018). This drove road was thus selected for study since it has the potential to act as a refuge for sand racers, and it could be a good location for extending knowledge of sand racer distributions in their area of contact and for analysing the factors underlying the species limits between P. hispanicus and P. edwarsianus. In addition, it is one of the areas where the distribution limits between both species are least known (Bisbal-Chinesta & Garcia-Marsà 2015, Faria et al. 2021).

This study relies on the morphological differentiation of *P. hispanicus* and *P. ed-*

warsianus to improve the knowledge on their distributions (Molina et al. 2020, Faria et al. 2021). Specifically, the main aims of this study are (i) to determine the spatial distribution of *P. hispanicus* and *P. edwarsianus* along the Cañada Real Conquense in the Cuenca province, from the sierra foothills across to the cultivated plains, and (ii) to identify the spatial patterns of overlap and/or segregation for both species at the local scale. Finally, we aim to characterise the landscape of the study area (lithology, vegetation) and (iii) determine its influence on species distributional patterns.

MATERIALS AND METHODS

Study area

The study was carried out along a 70km sector of the Cañada Real Conquense, between Fresneda de Altarejos and Las Pedroñeras (Cuenca Province, Figure 1). This corresponds to a known area of contact between P. hispanicus and P. edwarsianus where no records attributed to each species exist (FARIA et al. 2021). This stretch spans a landscape and land use gradient from the foothills of the Sierra de Cuenca, with their abundant forest patches and little anthropic influence, to the intensively cultivated valley floor, where practically no unploughed terrain exists away from the drove road itself. These changes in terrain and land use accompany a change in lithology (Table 1, IGME 1985), with hard substrata of Cretaceous origin (limestones, dolomites and sandstones) predominating in the sierra and softer, sedimentary Neogene and Quaternary material (sand and silty soils, conglomerates) in the valley bottom. The

Table 1: Geochronology of main lithologies present in the study area according to IGME (1985).

Geological Era / System	Lithology
Cenozoic / Quaternary	Gravels, conglomerates, sands and silts
Cenozoic / Miocene – Pliocene	Sandstones, conglomerates, clays, limestones and evaporites
Cenozoic / Paleogene – Neogene	Conglomerates, sandstones, clays, limestones and evaporites
Mesozoic / Cretacic	Dolomites, limestones, marl and sandstones
Mesozoic / Jurasic – Cretacic	Limestones, dolomites, marl, sandstones and conglomerates

drove road here is well preserved, having continuous cover of grassland and scrub with scattered trees, only small areas having been tilled or otherwise modified.

Sampling

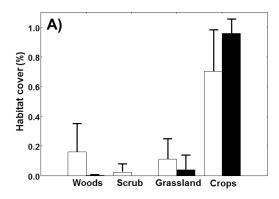
The area was first prospected in July 2020 when reptiles were searched for 20 minutes along each of the 13 transects and sand racer presence was confirmed along the length of the drove road. In April 2021, under optimum sampling conditions (12-18°C temperatures and high reptile activity), 20 points of the drove road, including the original 13, were sampled. These were evenly spaced along the drove road (Average ± SD intersample distances 3329 ± 3890m, Figure 1). Two fieldworkers conducted an intensive search for sand racers along a transect at each sample point, checking habitat features regularly used by lizards, such as stone piles, walls and scrub patches, as well as looking under stones and other objects under which they might shelter. The transects spanned 500m along the drove road, centred on it and extending to either side to include its entire breadth (20-40m at most sites). Each transect was

searched for 40 minutes. On transects where sand racers were present, all observed sand racers were annotated and attempts were made to capture up to three individuals to examine for the presence (*P. edwarsianus*) or absence (*P. hispanicus*) of a supralabial scale below the subocular scale (Fitze *et al.* 2011, San-José *et al.* 2012). All captives were released unharmed where they were found, after identification.

Habitat characterization

The area occupied by different substrate types, associated with distinct geological periods (see Table 1), was measured, as well as the different extents of plant cover (woodland, scrub, grassland, crops), in order to investigate for environmental factors that might determine the segregation of the two species. These data were obtained for a 500m buffer zone centred on the midpoint of each transect employing a GIS. All spatial analyses were performed using geoprocessing tools under ArcGIS for Desktop 10.7 (Environmental Systems Research Institute, Redlands, CA) and official cartographies of lithology (IGME 1985) and vegetation from the CLC 2018 dataset in

MALO ET AL.



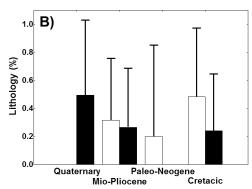


Figure 2: Average cover (+SD) of vegetation (left panel, A) and lithology (right panel, B) on transects with observations of *Psammodromus edwarsianus* (empty bars) and *P. hispanicus* (filled bars) along a section of the Conquense Drove Road.

the CORINE landcover project (EEA, 2022). The small altitudinal range of the study area (685–991m a.s.l.) relative to that known for the two species, and its limited spatial extent, precludes the occurrence of significant differences in large-scale climatic factors, such as those analysed by FITZE *et al.* (2011).

Statistical analyses

The GIS data obtained were converted to percentage cover and examined by non-parametric statistical analysis, given the low number of available observations. Spearman's r correlations were employed to assess relationships detected between lithographic and vegetational variables, while Mann-Whitney U tests were used to compare different cover values between observations for each species. The analyses were carried out with STATISTICA 8.0 (StatSoft, 2007).

RESULTS

The April 2021 sampling found 57 sand

racers in total on 17 of the 20 transects. Captures were successful on 11 transects, the species captured being P. edwarsianus (8 individuals) on five transects and P. hispanicus (13 individuals) on six transects. In seven transects we captured more than one sand racer, but there were no instances where both species were caught on the same transect. As evident in Figure 1C, all P. edwarsianus observations were in the northern part of the sampled area, at altitudes of 856-911m a.s.l., and those of P. hispanicus were in the south, at 685-750m. a.s.l. The transects that marked the confirmed separation of the two species were 6.14km apart, including in the middle one transect where no individuals could be captured.

For the 11 transects where lizards were captured taken together, the increase in crop cover correlates with reduced woodland (R = -0.81; p = 0.002), scrub (R = -0.68; p = 0.022) and grassland (R = -0.88; p < 0.001) cover; and the cover of grasslands is associated with those of woodlands (R = 0.68; p = 0.021) and scrub (R = 0.77; p = 0.006). Moreover, there is a positive association

between Cretaceous substrate cover and grasslands (R = 0.091; p < 0.001) and a negative association between such substrate and cultivation (R = -0.85; p = 0.001). However, at the scale of buffers the extent of different lithologies shows no correlation with each other (p > 0.1 in all cases).

The observations of both species show differences between them with respect to lithology and vegetation (Figure 2), although the small sample sizes and the variability present within the buffer zones restricts the clarity of the results. Nevertheless, there is a significant association of P. hispanicus with high cover values of Quaternary substrates (adjusted Z = -2.12, p = 0.034); and a marginal tendency of P. edwarsianus to occur in areas of greater tree cover (adjusted Z = 1.69; p = 0.091).

Discussion

The results provide detailed information on the distribution of the two species in a previously poorly defined contact area and they point to a spatial pattern of no overlap, likely mediated by distinct habitat selection. These last data may be useful in refining species distribution models at small spatial scales, such as it has been the case with various taxonomic groups (Brambilla et al. 2019, Goudarzi et al. 2021). They also offer the possibility of using Iberian sand racers as model species for studying niche segregation (Rouag et al. 2007, Fasola et al. 2020).

Our data supply an initial but rather detailed definition of the distribution limits of the two species in central Cuenca province, though a more intense survey could refine it at a more local scale. To be

specific, our observations indicate a North/ South segregation here, such that P. edwarsianus detections happened from the sierras to north of Las Pedroñeras, while P. hispanicus occurs further south from there. This amounts to a small westward extension of the previously known inter-specific boundary that was based on genetic analysis of a few individuals (FARIA et al. 2021, Figure 1). Thus five 10-km UTM squares (WK50, WJ49, WJ48, WJ38, WJ37) are added to the known Iberian distribution of P. edwarsianus (SIARE 2022). There are existing records of P. hispanicus from two of them (WJ49 and WJ38) although both may date from before the species were split. Our captures show that one of the new squares (WJ37) is shared by P. hispanicus and P. edwarsianus and they also add one new square (WJ25) to the known range of P. hispanicus. It is emphasised that all the sampled sites form part of the continuous strip that is the Cañada Real Conquense or "de los Chorros" drove road and that there are no obstacles to species dispersal along it. The morphological differences that allow in-the -hand differentiation of the two species will facilitate intensive studies of their distribution and ecology (San-José et al. 2012, MOLINA et al. 2020), which will not only permit the inter-species boundaries to be mapped rapidly but also will allow these lacertids to serve as a model for studying segregation by habitat among sister species. Such studies at fine scales will require the complementary use of genetic tools (e.g., microsatellites) to assess potential gene flow between species in their contact zone, as it occurs in other reptiles (Carretero 2008, Speybroeck et al. 2020).

Our results suggest that the two species

are segregated on a landscape scale (in the range of one to a few kilometres) as a function of substrate type and land use. In the study area, substrate type has historically conditioned human use and restricted cropping to softer and deeper soils, and the relevance for sand racer distributions of lithology and vegetation structure can thus not be disentangled. Psammodromus edwarsianus is associated with harder substrates of non-Quaternary origin subject to less human impact and offering habitat mosaics with copses, scrub and patches of permanent grassland. In contrast, P. hispanicus occupies more modified areas; croplands with patches of grassland on softer substrata (see however BISBAL-Chinesta & Garcia-Marsà 2015). There is an altitudinal difference between the capture sites of the two species but in view of the wider distribution of both, and since *P*. edwarsianus inhabits low altitude sites throughout its Mediterranean distribution (Fitze et al. 2011, Faria et al. 2021), this may just indicate local co-variation with substrate types and vegetation. Their separation according to landscape factors refines previous eco-evolutionary descriptions regarding the species limits on a regional scale, rooted in their evolutionary divergence around the Miocene-Pliocene transition and reflected at present on the more pronounced Mediterranean macroclimate of the eastern area occupied by P. edwarsianus (greater seasonality of precipitations, higher temperatures during the wettest quarter and milder winters; see Fitze et al. 2011).

Within the framework of a hierarchical habitat selection of species (Morin *et al.* 2020), such differentiation at the geograph-

ical scale defines the broad East/West segregation of the two species. Meanwhile factors linked to lithology and landscape structure correspond with the North/South segregation detected in our study area at a kilometric scale. There may possibly also be some fine-scale differentiation of habitat selection between the two species involving competition and/or some other distinct community context, which would merit closer investigation. At this scale, very local variables related to microclimate, plant cover, productivity and refuge should be also included to fully understand the underlying variables responsible of segregation, which could be also linked to morphological variables of the species (Bombi et al. 2009, Gomes et al. 2016). The small morphological differences between the two species (Fitze et al. 2011, San-José et al. 2012) may be significant in this regard: in particular, P. hispanicus is somewhat larger and heavier with a broader head whereas P. edwarsianus is slender and proportionately longer-tailed. Alongside this, the plant communities of the limestone and other hard substrates where P. edwarsianus was found largely consist of permanent grassland and dwarf scrub, whereas annual grasses and bare ground predominate on the drier, sandier substrates occupied by P. hispanicus (MATEO SANZ 1996). Such vegetational differences have been found elsewhere to be important for lacertid segregation (Mizsei et al. 2020), although other features such as differences in aggressiveness may also be involved in interspecific segregation at local scales (Vanhooydonck et al. 2000, Downes & BAUWENS 2002).

Finally, this study offers a new perspec-

tive on the processes that underlie spatial segregation between sand racer species, and it suggests interesting avenues for further investigation. In the first instance, it would be useful to replicate this type of sampling at other locations where P. hispanicus and P. edwarsianus meet, in order to refine distribution maps and to confirm the significance of landscape variables that may determine species limits. A more intense survey of our study area could also refine the definition of range limits of the species there and confirm or not their local segregation described here, which is based on a small sample size. The value of a detailed study of competition/segregation between these two sister species at a spatial scale of a few tens of metres is also highlighted, given that our results suggest that there may exist sites of practically direct contact between individuals of both of them (Elstrott & Irschick 2004, Rouag et al. 2007, Carretero 2008, Gomes et al. 2016). The same situation would permit the existence of reproductive isolation based on phenotypic features between the two species to be investigated (Gabirot et al. 2012, San-José et al. 2012). Drove roads would be outstandingly useful for such studies since these strips of land represent large experimental transects that cross landscapes, traversing all manner of substrate and vegetation types, serving as biological corridors for all organisms, particular small or medium-sized ones such as lacertids relying on grasslands (Hilty, et al. 2020).

Acknowledgements

This study is funded by LIFE Cañadas

EU project (LIFE 18 NAT/ES/000930). The Dirección General de Medio Natural y Biodiversidad of the Junta de Comunidades de Castilla-La Mancha provided permission to work on drove roads. The Comunidad de Madrid supports the research group through the REMEDINAL TE-CM Research Network (P2018/EMT4338). Comments by two anonymous reviewers to a previous version of the manuscript improved the final text.

REFERENCES

Azcárate, F.M.; Robleño, I.; Seoane, J.; Manzano, P. & Peco, B. (2013a). Drove roads as local biodiversity reservoirs: effects on landscape pattern and plant communities in a Mediterranean region. *Applied Vegetation Science* 16: 480–490.

Azcárate, F.M.; Seoane, J.; Castro, S. & Peco, B. (2013b). Drove roads: Keystone structures that promote ant diversity in Mediterranean forest landscapes. *Acta Oecologica* 49: 107–115.

BISBAL-CHINESTA, J.F. & GARCIA-MARSÀ, J.A. (2015). Nueva cita para la distribución de *Psammodromus edward-sianus* en el sur de Aragón. *Butlletin Sociedad Catalana Herpetologia* 22: 24-28.

Bombi, P.; Salvi, D.; Luiselli, L. & Bologna, M.A. (2009). Modelling correlates of microhabitat use of two sympatric lizards: a model selection approach. *Animal Biology* 59: 109-126.

Brambilla, M.; Gustin, M.; Cento, M.; Ilahiane, L. & Celada, C. (2019). Predicted effects of climate factors on mountain species are not uniform over different spatial scales. *Journal of Avi*

- an Biology 2019: e02162.
- Carretero, M.A. (2008). An integrated assessment of a group with complex systematics: the Iberomaghrebian lizard genus *Podarcis* (Squamata, Lacertidae). *Integrative Zoology* 3: 247-266.
- CORDERO, G.; MALIUK, A.; SCHLINDWEIN, X.; WERNEBURG, I. & YARYHIN, O. (2021). Phylogenetic patterns and ontogenetic origins of limb length variation in ecologically diverse lacertine lizards. *Biological Journal of the Linnean Society* 132: 283-296.
- Downes, S. & Bauwens, D. (2002). An experimental demonstration of direct behavioural interference in two Mediterranean lacertid lizard species. *Animal Behaviour* 63: 1037-1046.
- Elstrott, J. & Irschick, D.J. (2004). Evolutionary correlations among morphology, habitat use and clinging performance in Caribbean Anolis lizards. *Biological Journal of the Linnean Society* 83: 389-398.
- EEA -EUROPEAN ENVIRONMENT AGENCY(2022). Copernicus Land Monitoring
 Service CORINE Land Cover. User
 Manual. Available online: https://
 land.copernicus.eu/user-corner/
 technical-library/clc-product-usermanual (accessed on 7 July 2022).
- Falaschi, M.; Manenti, R.; Thuiller, W. & Ficetola, G.F. (2019). Continental-scale determinants of population trends in European amphibians and reptiles. *Global Change Biology* 25: 3504–3515.
- FARIA, J.F.; CARRETERO, M.A. & HARRIS, D.J. (2021). Further molecular assessment of the distribution of Spanish sand racers (*Lacertidae*; *Psammodromus*). *Basic and Applied Herpetology* 35:

- 77-83
- FASOLA, M.; RAZZETTI, E.; SINDACO, R.; ZILI-ANI, U.; DELLE MONACHE, D.; PELLITTER-I-ROSA, D.; RAQUEL VASCONCELOS, R. & CARRANZA, S. (2020). Ecological preferences of the endemic reptile community of Socotra. *Rendiconti Lincei. Scienze Fisiche e Naturali* 31: 687-701.
- Fitze, P.S.; González-Jimena, V.; San-José, L.M.; San Mauro, D.; Aragón, P.; Suárez, T. & Zardoya, R. (2011). Integrative analyses of speciation and divergence in *Psammodromus hispanicus* (Squamata: Lacertidae). *BMC Evolutionary Biology* 11: 347.
- Gabirot, M.; López, P. & Martín, J. (2012). Differences in chemical sexual signals may promote reproductive isolation and cryptic speciation between Iberian wall lizard populations. *International Journal of Evolutionary Biology* 2012: 698520.
- GARCÍA-PORTA J.; IRISARRI, I.; KIRCHNER, M.; Rodríguez, A.; Kirchhof, S.; Brown, J.L.; MacLeod, A.; Turner, A.P.; Ah-MADZADEH, F.; ALBALADEJO, G.; CRNOBR-NJA-ISAILOVIC, J.; DE LA RIVA, I.; FAWZI, A.; Galán, P.; Göçmen, B.; Harris, D.J.; Jiménez-Robles, O.; Joger, U.; Glavaš, O.J.; Karış, M.; Koziel, G.; Künzel, S.; Lyra, M.; Miles, D.; Nogales, M.; Oğuz, M.A.; Pafilis, P.; Rancilhac, L.; Rodríguez, N.; Rodríguez Concepción, B. Sanchez, E. Salvi, D.; Slimani, T.; S'KHIFA, A.; QASHQAEI, A.T.; ŽAGAR, A.; LEMMON, A.; MORIARTY LEMMON, E., Carretero, M.A.; CARRANZA, Philippe, H.; Sinervo, B.; Müller, J.; VENCES, M. & WOLLENBERG VALERO, K.C. (2019). Environmental temperatures shape thermal physiology as well

- as diversification and genome-wide substitution rates in lizards. *Nature Communications* 10: 4077.
- Gomes, V.; Carretero, M.A. & Kaliontzopoulou, A. (2016). The relevance of morphology for habitat use and locomotion in two species of wall lizards. *Acta Oecologica* 70: 87-95.
- Goudarzi, F.; Hemami, M.R.; Malekian, M.; Fakheran, S. & Martínez-Freiría, F. (2021). Species versus within-species niches: a multi-modelling approach to assess range size of a spring-dwelling amphibian. *Scientific Reports*11: 597.
- Groves, C.R.; Jensen, D.B.; Valutis, L.L.; Redford, K.H.; Shaffer, M.L.; Scott, J.M.; Baumgartner, J.V.; Higgins, J.V.; Beck, M.W. & Anderson, M.G. (2002). Planning for biodiversity conservation: putting conservation science into practice. *Bio Science* 52: 499-512.
- Hevia, V.; Azcárate, F.M.; Oteros-Rozas, E. & González, J.A. (2013). Exploring the role of transhumance drove roads on the conservation of ant diversity in Mediterranean agroecosystems. *Biodiversity and Conservation* 22: 2567-2581.
- Hevia, V.; Bosch, J.; Azcárate, F.M.; Fernández, E.; Rodrigo, A.; Barril-Graells, H. & González, J.A. (2016). Bee diversity and abundance in a livestock drove road and its impact on pollination and seed set in adjacent sunflower fields. *Agriculture, Ecosystems and Environment* 232: 336–344.
- HILTY, J.; WORBOYS, G.L.; KEELEY, A.; WOODLEY, S.; LAUSCHE, B.; LOCKE, H.; CARR, M.; PULSFORD I.; PITTOCK, J.; WHITE, J.W.; THEOBALD, D.M.; LEVINE, J.; REULING, M.; WATSON, J.E.M.; AMENT, R. & TABOR, G.M. (2020). Guidelines for

- conserving connectivity through ecological networks and corridors. Best Practice Protected Area Guidelines Series No. 30. IUCN. Gland, Switzerland.
- IGME. (1985). Mapa Geológico de la Península Ibérica, Baleares y Canarias. Instituto Geológico y Minero de España, Madrid. https://www.igme.es/ (accessed on 14 November 2022).
- KALIONTZOPOULOU, A.; PINHO, C.; HARRIS, D.J. & CARRETERO, M.A. (2011). When cryptic diversity blurs the picture: a cautionary tale from Iberian and North African *Podarcis* wall lizards. *Biological Journal of the Linnean Society* 103: 779 -800.
- Mace, G. (2004). The role of taxonomy in species conservation. *Philosophical Transactions of the Royal Society London B* 359: 711-719.
- MALO, J.E. & MATA, C. (2021). The potential role of drove roads as connecting corridors for birds between Natura 2000 Sites. *Birds* 2: 314–328.
- Manzano, P. & Malo, J.E. (2006). Extreme long-distance seed dispersal via sheep. *Frontiers in Ecology and the Environment* 4: 244–248.
- Martínez-Freiría, F.; Freitas, I.; Zuffi, M.A.L.; Golay, P.; Ursenbacher, S. & Velo-Antón, G. (2020). Climatic refugia boosted allopatric diversification in Western Mediterranean vipers. *Journal of Biogeography* 47: 1698-1713.
- Mateo Sanz, G. (1996). Sobre la flora y vegetación de las Hoces del Cabriel (Cuenca-Valencia). Flora Montiberica 3: 34-44.
- MIZSEI, E.; FEJES, Z.; MALATINSZKY, A.; LENGYEL, S. & VADÁSZ, C. (2020). Reptile responses to vegetation structure in a

- grassland restored for an endangered snake. *Community Ecology* 21: 203-212.
- Molina, C.; Tamar, K.; González de la Vega, J.P.; Burriel-Carranza, B.; Fernandez Guiberteau, D. & Carranza, S. (2020). New records on the distribution of the Spanish sand racer species (Squamata, *Psammodromus*) in Spain, Iberian Peninsula. *Basic and Applied Herpetology* 34: 59-66.
- MORIN, S.J. BOWMAN, J.; MARROTTE, R.R. & FORTIN, M.J. (2020). Fine-scale habitat selection by sympatric Canada lynx and bobcat. *Ecology and Evolution*. 10: 9396-9409.
- Oteros-Rozas, E.; Ontillera-Sánchez, R.; Sanosa, P.; Gómez-Baggethun, E.; Reyes-García, V. & González, J.A. (2013). Traditional ecological knowledge among transhumant pastoralists in Mediterranean Spain: learning for adaptation to global change. *Ecology and Society* 183, 33.
- Rodríguez, G.; Mateo, M.C.; Gastón, A., Saura, S. & Gurrutxaga, M. (2018). Autopistas salvajes: propuesta de WWF España para una Red Estratégica de Corredores Ecológicos entre espacios Red Natura 2000. WWF/Adena. Madrid, España.
- ROUAG, R.; DJILALI, H.; GUERAICHE, H. & LUISELLI, L. (2007). Resource partitioning patterns between two sympatric lizard species from Algeria. *Journal of Arid Environments* 69: 158-168.
- San-José, L.M.; Gonzalez-Jimena, V. & Fitze, P.S. (2012). Patterns of phenotypic variation reveal substantial differentiation in sexual dimorphism of three *Psammodromus* (Squamata, Lacertidae) species. *Contributions to Zoology* 81:

- 181-197.
- SIARE (2022). Servidor de Información de Anfibios y Reptiles de España. Asociación Herpetológica Española, Madrid http://www.herpetologica.es (accessed on 14 November 2022)
- Speybroeck, J.; Beukema, W.; Dufresnes, C.; Fritz, U.; Jablonski, D.; Lymberakis, P.; Martínez-Solano, I.; Razzetti, E.; Vamberger, M.; Vences, M.; Vörös, J. & Crochet, P.A. (2020). Species list of the European herpetofauna 2020 update by the Taxonomic Committee of the Societas Europaea Herpetologica. *Amphibia-Reptilia* 41: 139-189.
- STATSOFT, INC. (2007). STATISTICA (data analysis software system), version 8.0. Statsoft, Inc. Tulsa, Oklahoma. USA.
- Vanhooydonck, B.; Van Damme, R. & Aerts P. (2000). Ecomorphological correlates of habitat partitioning in Corsican lacertid lizards. *Functional Ecology* 14: 358-368.